# LAND FOR SALE

235 +/- Acres

Lee County, Arkansas



## **OFFERED BY:**



MANAGEMENT • REAL ESTATE • LAND AUCTIONS APPRAISALS • CONSULTING • INVESTMENTS

## **For Additional Information Contact:**

Glaub Farm Management, LLC Jeffrey Hignight 1702 Stone, Suite C Jonesboro, AR 72401

Office: (870) 972-6996 Fax: (870) 931-5985

Email: <a href="mailto:info@glaubfm.com">info@glaubfm.com</a>
Website: <a href="mailto:www.GlaubFM.com">www.GlaubFM.com</a>

#### **GARDNER WILKES FARM SUMMARY**

Property Overview:

This 235 +/- acre Arkansas farm for sale is comprised of two tracts located in Lee County.

Tract 1 lies to the west of Moro on Highway 238. This tract consists of 168+/- total acres with 167.5 tillable acres. Approximately 100 acres irrigated. Soils are mostly comprised of Loring, Falaya, Henry, Grenanda, and Calhoun silt loams with a NCCPI rating of 60.8. The land is suitable for multiple crops and can be improved to increase irrigation and productivity.



Tract 2 lies south of Marianna just west of Highway 1 on County road 242/Pilgrim Rd. This tract consists of 67+/- total acres with 61.98 tillable acres. Approximately 49 acres are irrigated with a submersible well. Soils are mostly comprised of Loring, Calloway, and Falaya silt loams with a NCCPI rating of 60.7. The land is suitable for multiple crops and can be improved to increase

irrigation and productivity.

**Inspections:** Contact Glaub Farm Management, LLC to inspect farms.

**Acreage:** 235+/- Tax Parcel Acres

**FSA Data:** Cropland Acres – 229.48 acres

**Lease:** The farm is leased for 2022.

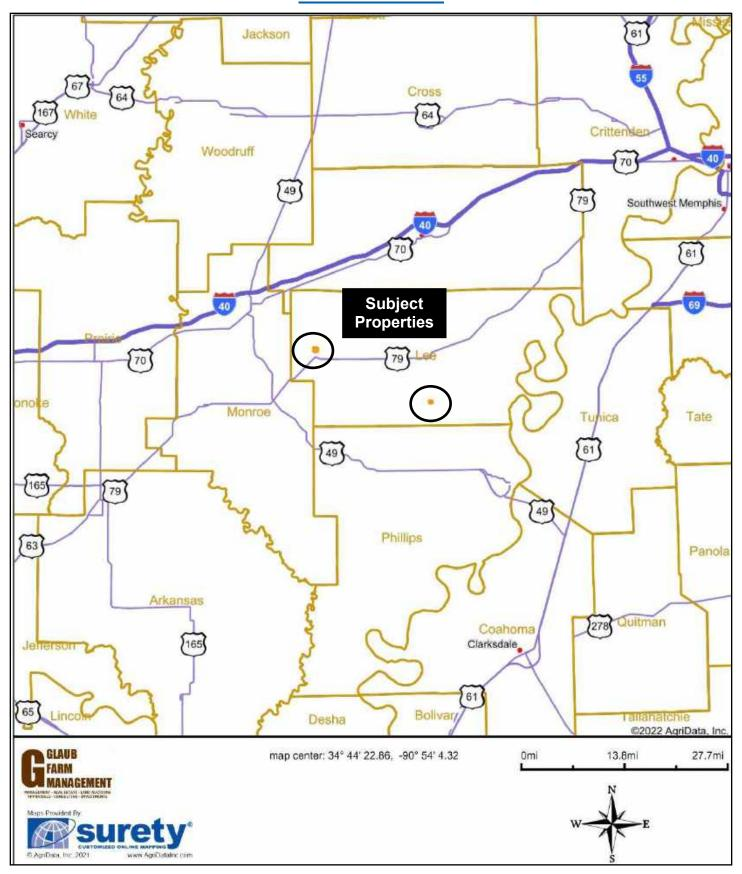
Oil, Gas & Mineral: All rights owned will transfer.

Real Estate Taxes: \$1,505 (Estimate)

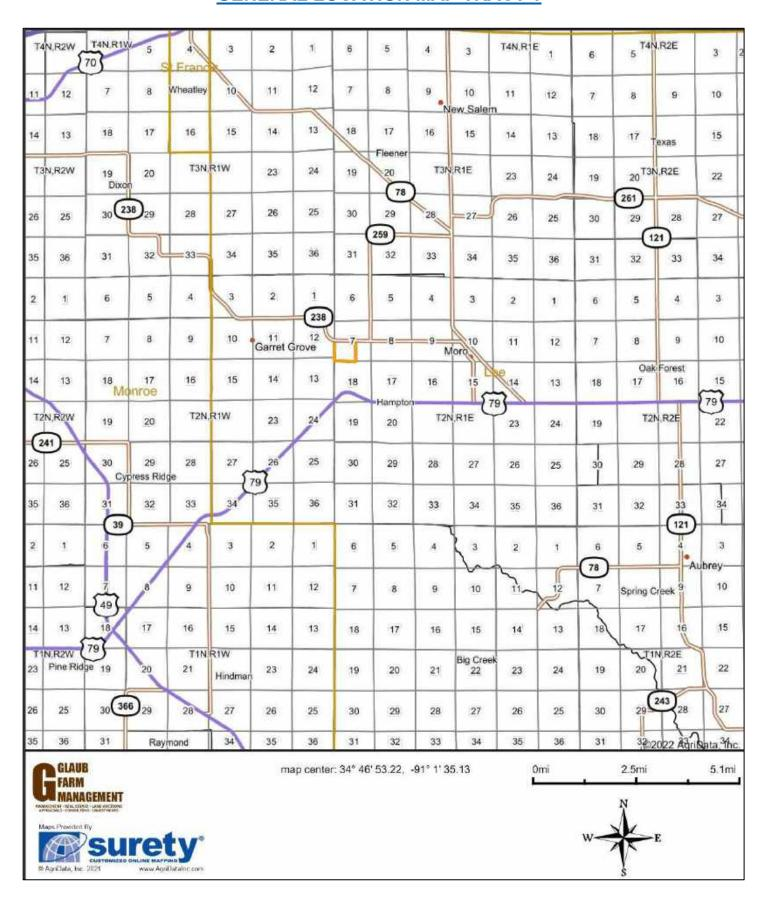
Online Map: <a href="https://app.terrastridepro.com/property/518642/map?referer=iframe">https://app.terrastridepro.com/property/518642/map?referer=iframe</a>

**Asking Price**: \$1,034,000

#### **REGIONAL MAP**



#### **GENERAL LOCATION MAP TRACT 1**

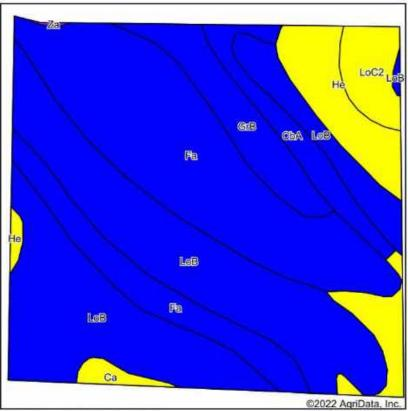


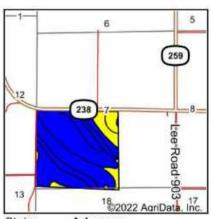
## **AERIAL MAP TRACT 1**



## **SOILS MAP TRACT 1**

## Soils Map





State: Arkansas
County: Lee
Location: 7-2N-1E
Township: Hampton
Acres: 164.34
Date: 1/28/2022







Soils data provided by USDA and NRCS.

Area ;	Symbol: AR077, Soil Area Version: 21					24
Code	Soil Description	Acres	Percent of field	Non-Irr Class Legend	Non-Irr Class *c	*n NCCPI Overall
LoB	Loring silt loam, 1 to 3 percent slopes, west	68.17	41.5%		lle	61
Fa	Falaya silt loam, 0 to 1 percent slopes, occasionally flooded, brief duration	54.79	33.3%		llw	63
He	Henry slit loam, 0 to 1 percent slopes	15.32	9.3%		Illw	56
GrB	Grenada silt loam, 1 to 3 percent slopes	10.81	6.6%		lle	59
СЬА	Calloway silt loam, 0 to 1 percent slopes	7.67	4.7%		llw	58
LoC2	Loring silt loam, 3 to 8 percent slopes, eroded	5.84	3.6%		llle	53
Ca	Calhoun silt loam	1.63	1.0%		Hw	77
Za	Zachary soils, frequently flooded	0.11	0.1%		Vw	20
		-50.	***	Weighted Average	2.14	*n 60.8


<sup>\*</sup>n: The aggregation method is "Weighted Average using all components"

<sup>\*</sup>c: Using Capabilities Class Dominant Condition Aggregation Method

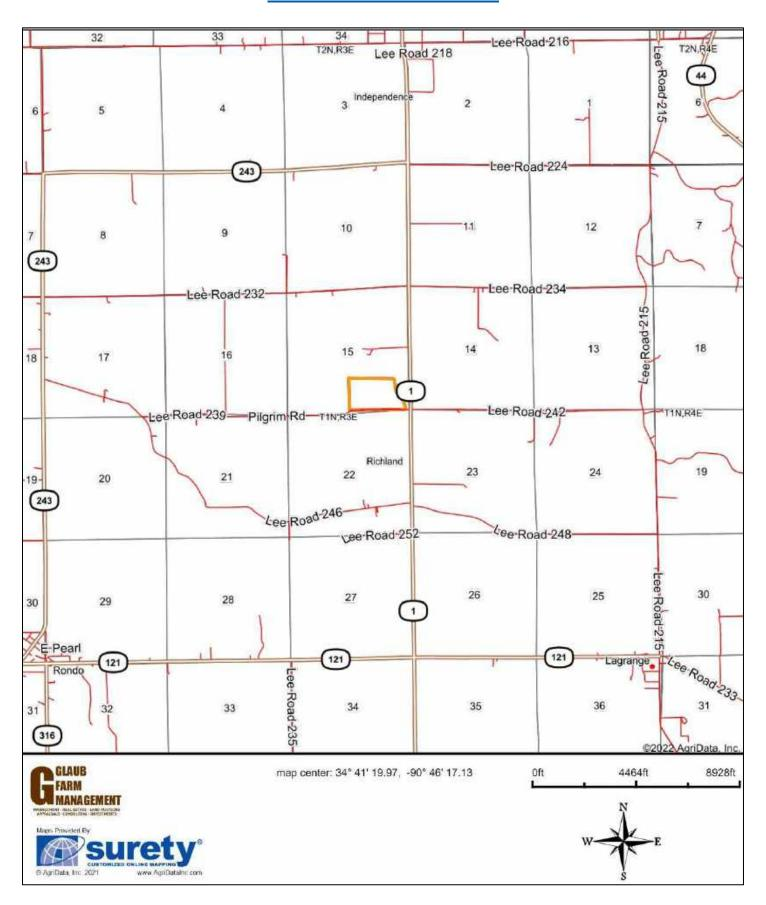
## **TOPO MAP TRACT 1**



## **CROP HISTORY TRACT 1**



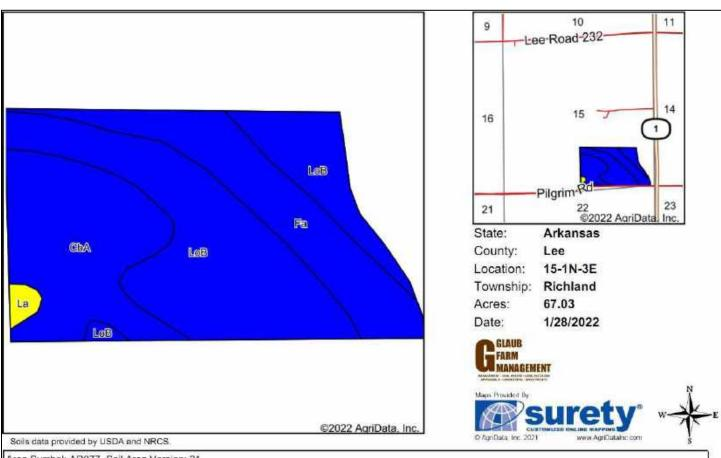
## **OVERVIEW MAP TRACT 2**



## **AERIAL MAP TRACT 2**



## **SOILS MAP TRACT 2**



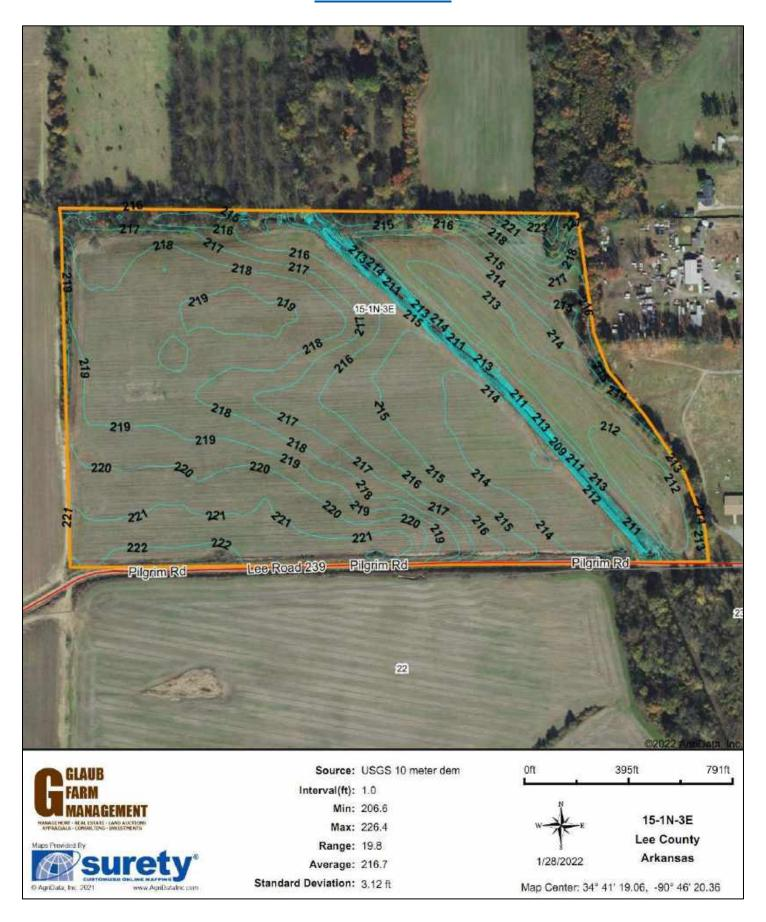
Area:	Symbol: AR077, Soil Area Version: 21					
Code	Soll Description	Acres	Percent of field	Non-irr Class Legend	Non-Irr Class *c	*n NCCPI Overail
LoB	Loring silt loam, 1 to 3 percent slopes, west	32,17	48.0%		lle	61
CbA	Calloway silt loam, 0 to 1 percent slopes	18.74	28.0%		Ilw	58

58 Falaya silt loam, 0 to 1 percent slopes, occasionally flooded, brief 15.31 22.8% 63 Fa llw duration La Lagrange fine sandy loam 0.81 1.2% Illw 71 Weighted Average 2.01 n 60.7

<sup>&</sup>quot;n: The aggregation method is "Weighted Average using all components"

<sup>\*</sup>c: Using Capabilities Class Dominant Condition Aggregation Method

## **TOPO TRACT 2**



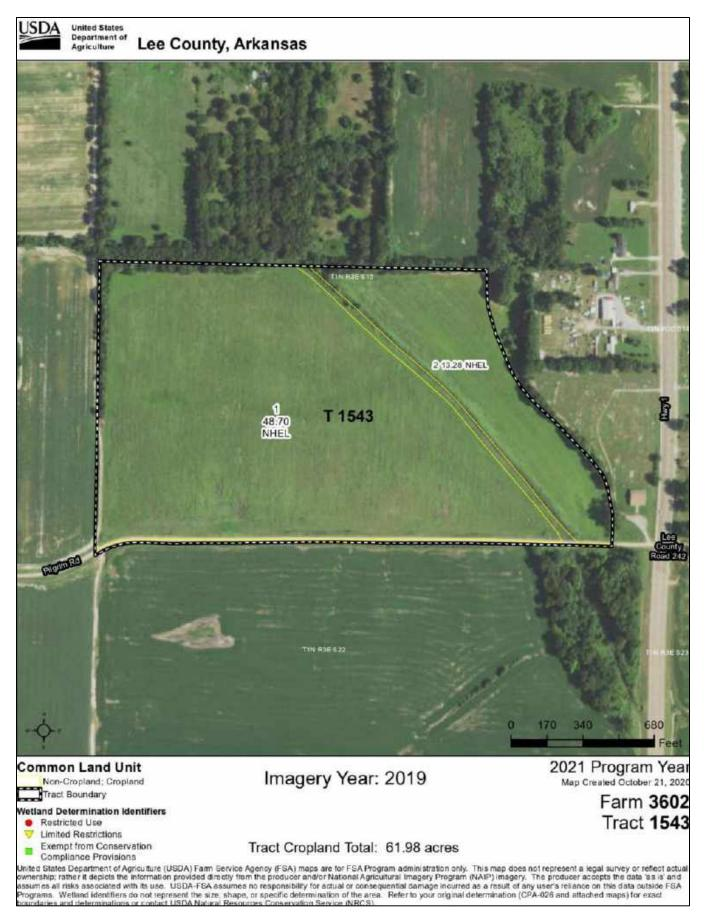
## **CROP HISTORY TRACT 2**



#### **FSA MAP TRACT 1**



#### **FSA MAP TRACT 2**



#### **FSA 156-EZ**

FARM: 3602

Arkansas U.S. Department of Agriculture Prepared: 1/31/22 7:22 AM

 Lee
 Farm Service Agency
 Crop Year: 2022

 Report ID: FSA-156EZ
 Abbreviated 156 Farm Record
 Page: 1 of 2

DISCLAIMER: This is data extracted from the web farm database. Because of potential messaging failures in MIDAS, this data is not guaranteed to be an accurate and complete representation of data contained in the MIDAS system, which is the system of record for Farm Records.

ARC/PLC G/l/F Eligibility: Eligible

CRP Contract Number(s): None

		DCP				CRP		Farm	Number of
Farmland	Cropland	Cropland	WBP	WRP	EWP	Cropland	GRP	Status	Tracts
238.11	229.48	229.48	0.0	0.0	0.0	0.0	0.0	Active	2

Conservation	Conservation	DCP Cropland	Cropped	MPL/FWP
0.0	0.0	7777 48	6.7	0.0

		AR	C/PLC		
PLC	ARC-CO	ARC-IC	PLC-Default	ARC-CO-Default	ARC-IC-Default
WHEAT, RICE-LGR, RICE-MGR	NONE	NONE	NONE	NONE	NONE

	Base	PLC	CCC-505
Crop	Acreage	Yield	CRP Reduction
WHEAT	GO 4	40	0.00

TRACT 1

Tract Number: 364 Description B5/A2

FSA Physical Location: Lee, AR

ANSI Physical Location: Lee, AR

BIA Range Unit Number:

HEL Status: HEL Determinations not complete
Wetland Status: Tract does not contain a wetland

WL Violations: None

						CRP	
Farmland	Cropland	DCP Cropland	WBP	WRP	EWP	Cropland	GRP
173.59	167.5	167.5	0.0	0.0	0.0	0.0	0.0

State	Other	Effective	Double	
Conservation	Conservation	DCP Cropland	Cropped	MPL/FWP
0.0	0.0	167.5	4.6	0.0

Сгор	Base Acreage	PLC Yield	CCC-505 CRP Reduction
WHEAT	60.7	40	0.00
RICE-LONG GRAIN	53.5	4478	0.00

FARM: 3602

Arkansas U.S. Department of Agriculture Prepared: 1/31/22 7:22 AM

Farm Service Agency

Crop Year: 2022

Report ID: FSA-156EZ

Abbreviated 156 Farm Record

Page: 2 of 2

GRP

DISCLAIMER: This is data extracted from the web farm database. Because of potential messaging failures in MIDAS, this data is not guaranteed to be an accurate and complete representation of data contained in the MIDAS system, which is the system of record for Farm Records.

Base

PLC

Acreage

CCC-505 **CRP Reduction** Yield

RICE-MED GRAIN

5.1 119.3 3960

0.00

Total Base Acres:

Owners: WILKES FAMILY LTD PTR

Other Producers: None

Tract Number: 1543

Description J8/B1

TRACT 2

FSA Physical Location: Lee, AR ANSI Physical Location: Lee, AR

**BIA Range Unit Number:** 

HEL Status: NHEL: no agricultural commodity planted on undetermined fields

0.0

Wetland Status: Tract does not contain a wetland

WL Violations: None

Farmland

0.0

CRP WBP WRP **DCP Cropland EWP** 

Cropland Cropland 64.52 61.98 61.98 0.0 0.0 0.0 0.0 0.0

1.6

0.0

Other Effective Double State Conservation Conservation **DCP** Cropland Cropped MPL/FWP

61.98

Base PLC CCC-505 **CRP Reduction** Crop Acreage Yield