# LAND FOR SALE

547.32 +/- Acres

Monroe County, Arkansas



# **OFFERED BY:**





# **For Additional Information Contact:**

Jeffrey Hignight 1702 Stone, Suite C Jonesboro, AR 72401 Office: (870) 972-6996

Fax: (870) 931-5985

Email: info@glaubfm.com

Ross Perkins

# 6 Heartland Dr, Suite A Bloomington, IL 61704 Office: (309) 665-0059

Mobile: (217)249-4115

Email: RPerkins@firstmid.com

### **FARM SUMMARY**

Property
Overview:

This 547.32 +/- acre investment is located on the east side of Brinkley, AR. The property is primarily silt loam soils with some silty clay and is irrigated.

Crops are primarily rice, corn and soybeans. The farm's have improvements ranging from

underground irrigation pipe, land leveling. All the

irrigation wells come with electric motors.

The property is currently leased. The cropland has

potential to be improved with precision leveling.

Sub surface irrigation is ample and the farm has potential for surface water

development. This property has waterfowl hunting potential.

**Inspections:** Contact Glaub Farm Management, LLC or First Mid Services to inspect farms.

**Acreage:** 547.32+/- FSA Farmland acres with 463.97+/- Cropland Acres

**Lease:** Property is subject to a crop and hunting leases.

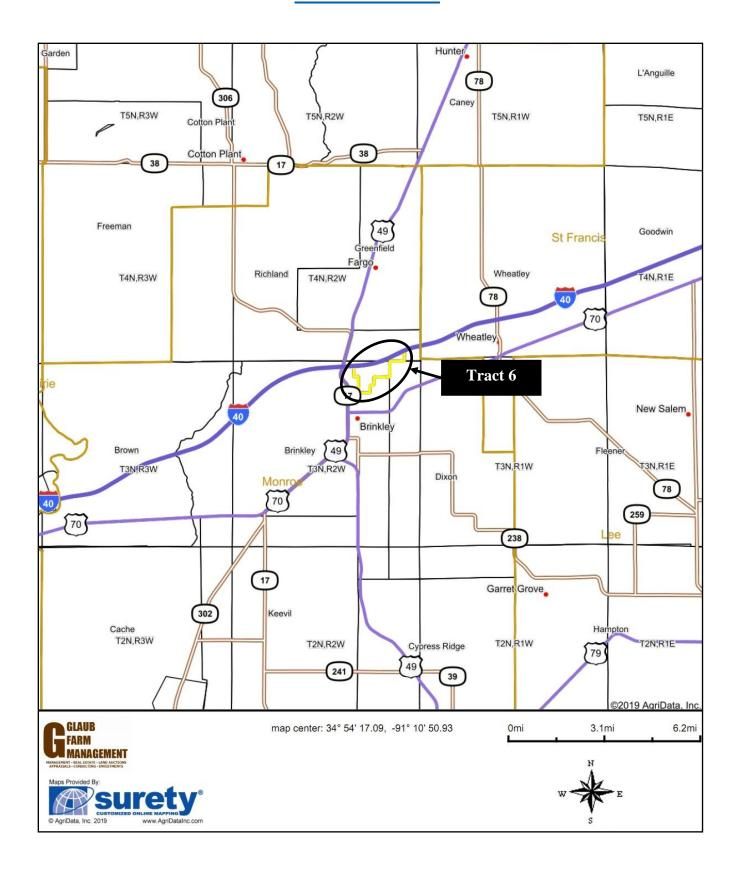
Oil, Gas & Mineral: All rights owned will transfer.

**Real Estate Taxes:** \$4,016.08 (2018)

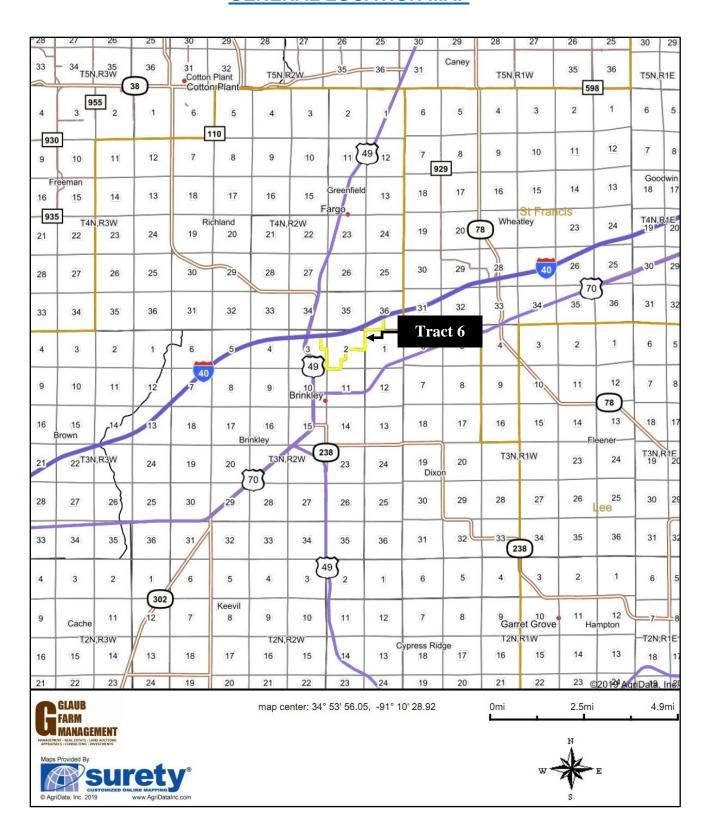
Online Map: <a href="https://app.terrastridepro.com/property/71492/map?referer=iframe">https://app.terrastridepro.com/property/71492/map?referer=iframe</a>

**Asking Price:** \$2,415,000

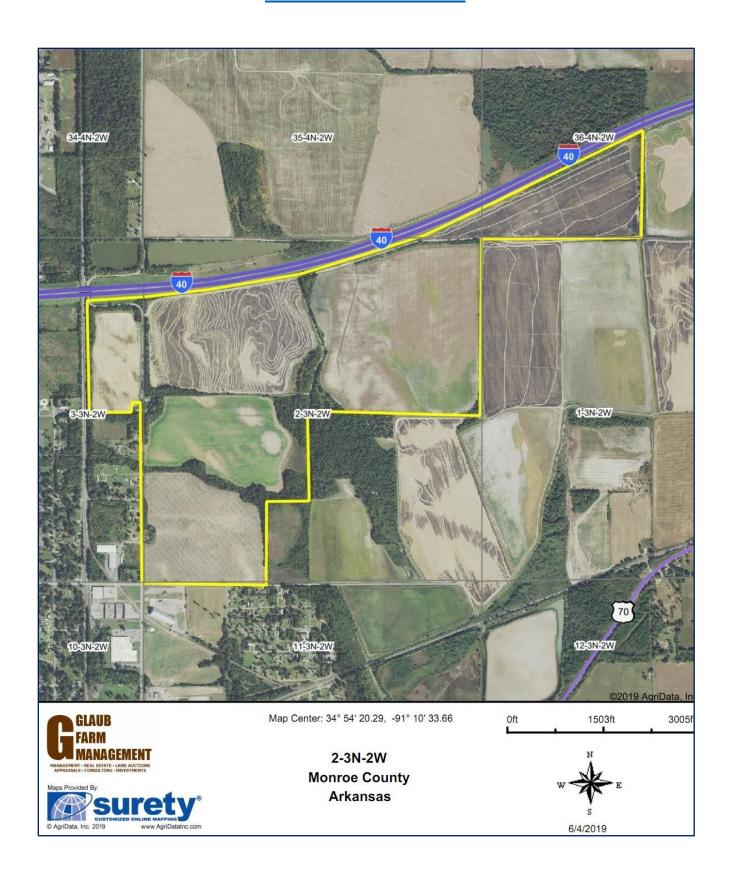
# **REGIONAL MAP**



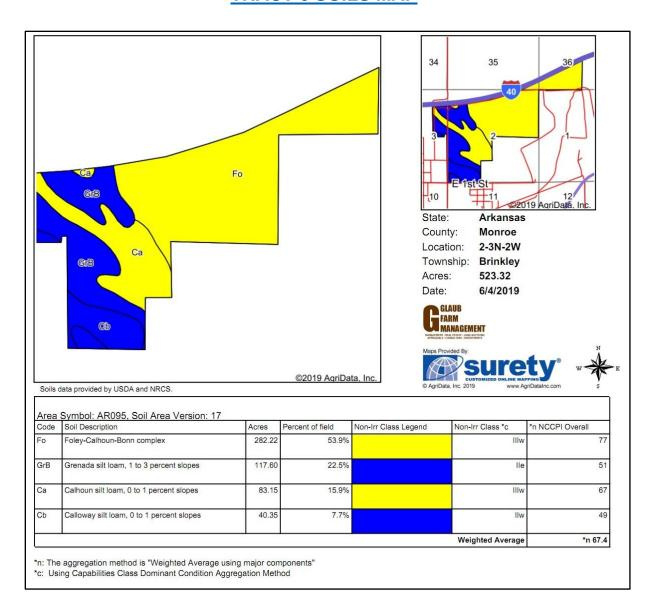
#### **GENERAL LOCATION MAP**



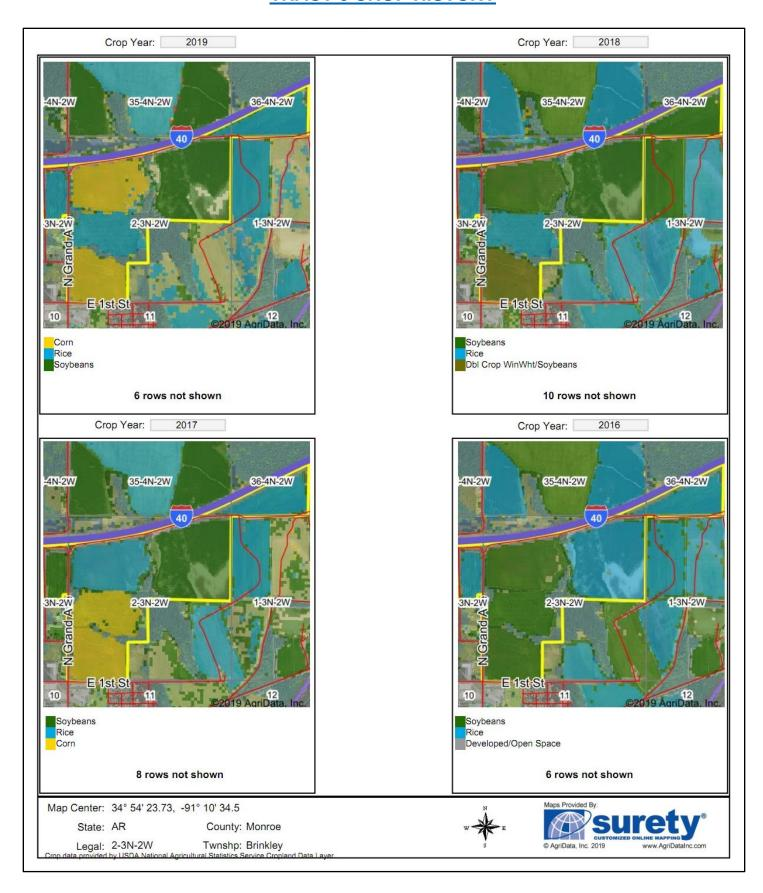
# **TRACT 6 AERIAL MAP**



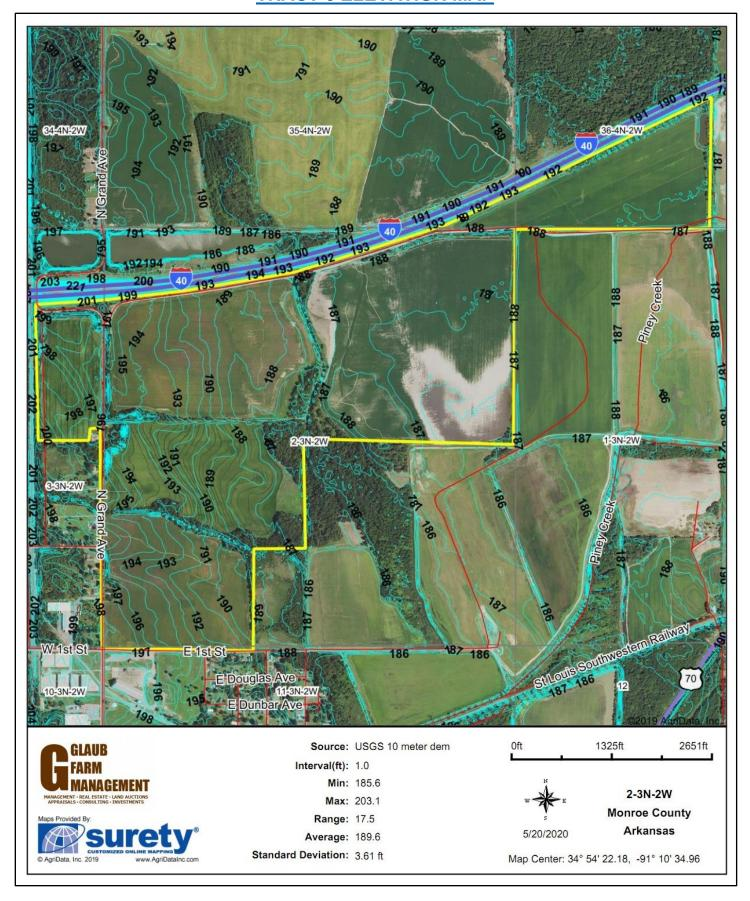
#### **TRACT 6 SOILS MAP**



#### **TRACT 6 CROP HISTORY**



# **TRACT 6 ELEVATION MAP**



# **TRACT 6 FSA Information**

FARM: 3447 Arkansas U.S. Department of Agriculture Prepared: 6/18/19 10:21 AM Monroe Farm Service Agency Crop Year: 2019 Report ID: FSA-156EZ Abbreviated 156 Farm Record Page: 1 of 2 DISCLAIMER: This is data extracted from the web farm database. Because of potential messaging failures in MiDAS, this data is not guaranteed to be an accurate and complete representation of data contained in the MiDAS system, which is the system of record for Fana Records. **Operator Name** Recon Number HIGH ROAD FARMS Farms Associated with Operator: 2572, 2983, 3107, 3242, 3278, 3280, 3436 ARC/PLC G/I/F Eligibility: Eligible CRP Contract Number(s): None DCP CRP Farm Status Number of Farmland Cropland Cropland WBP WRP/EWP Cropland GRP **Tracts** 0.0 547.32 463.97 463.97 0.0 0,0 0.0 Active 1 State Other Effective Double Conservation Conservation DCP Cropland Cropped MPL/FWP 0.0 0.0 463.97 166.0 0.0 ARC/PLC ARC-IC ARC-CO WHEAT, SOYBN PLC-Default RICE-LGR CTAP Tran CCC-585 CRP Reduction Base PLC Crop Acreage Yield Yield WHEAT 63.61 63 0.0 RICE-LONG GRAIN 268.86 5604 0.0 SOYBEANS 297.34 30 0.0 **Total Base Acres:** 629.81 Tract Number: 2842 Description H4-18 SEC 36, T4N, R2W FSA Physical Location: Monroe, AR ANSI Physical Location: Monroe, AR BIA Range Unit Number: HEL Status: NHEL: no agricultural commodity planted on undetermined fields Wetland Status: Wetland determinations not complete WL Violations: None DCP CRP Farmland Cropland Cropland WBP WRP/EWP Cropland GRP 547.32 463,97 463,97 0.0 0.0 0.0 0,0 State Other Effective Double Conservation Conservation **DCP Cropland** Cropped MPL/FWP 0.0 0.0 463.97 166,0 0.0 **CTAP Tran** Base PLC CCC-505 Crop Yield Yield **CRP Reduction** WHEAT 63.61 63 0.0 RICE-LONG GRAIN 268.86 5604 0.0 SOYBEANS 297.34 30 0.0

# **NOTES**