# LAND FOR SALE 82 +/- Acres Cleburne County, Arkansas





MANAGEMENT • REAL ESTATE • LAND AUCTIONS APPRAISALS • CONSULTING • INVESTMENTS

## For Additional Information Contact:

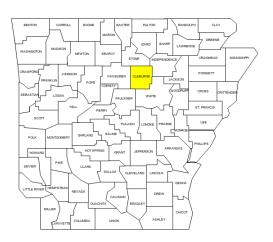
Glaub Farm Management, LLC Sam King, Ted Glaub, or Jeffrey Hignight 1702 Stone, Suite C Jonesboro, AR 72401 Office: (870) 972-6996 Fax: (870) 931-5985 Email: <u>sam@glaubfm.com</u> Website: <u>www.GlaubFM.com</u>

Serving Landowners in Arkansas, Mississippi, Missouri, and Tennessee

#### **Banner Loop Property Summary**

#### Property Overview:

Arkansas wooded land for sale in Cleburne County comprised of 82 +/acres near Concord, AR 23 miles SW of Batesville. The property is 26.3 miles NE of Heber Springs, 85.8 miles West of Jonesboro, 94.1 miles North of Little Rock, and 136 miles NW of Memphis. This property has gravel road frontage and utilities at the road. A dirt and gravel road extends through the length of the property providing access to the back of the property from a 4x4 truck or atv.



This property is the perfect mix of off-grid and remote, while also being less than 10 minutes from local convenience and grocery stores. This property would be ideal for a remote cabin with quick access to the lake or hunting property. The property has Fayetteville shale underneath, and all mineral rights will sell with the property. Recent logging on the property has thinned out mature trees over roughly 20". The remainders from the logging extraction have created wonderful habitats for wildlife and game cameras placed on the property revealed a healthy population of deer on the property including at least one 10-point buck. The properties are adjoined by woods with multiple water sources on the property. Two seasonal creeks cross the road on the property and feed into a low-lying area.

**Inspections:** Contact Sam King at Glaub Farm Management, LLC to inspect the property.

Acreage: 82 +/- Taxed acres

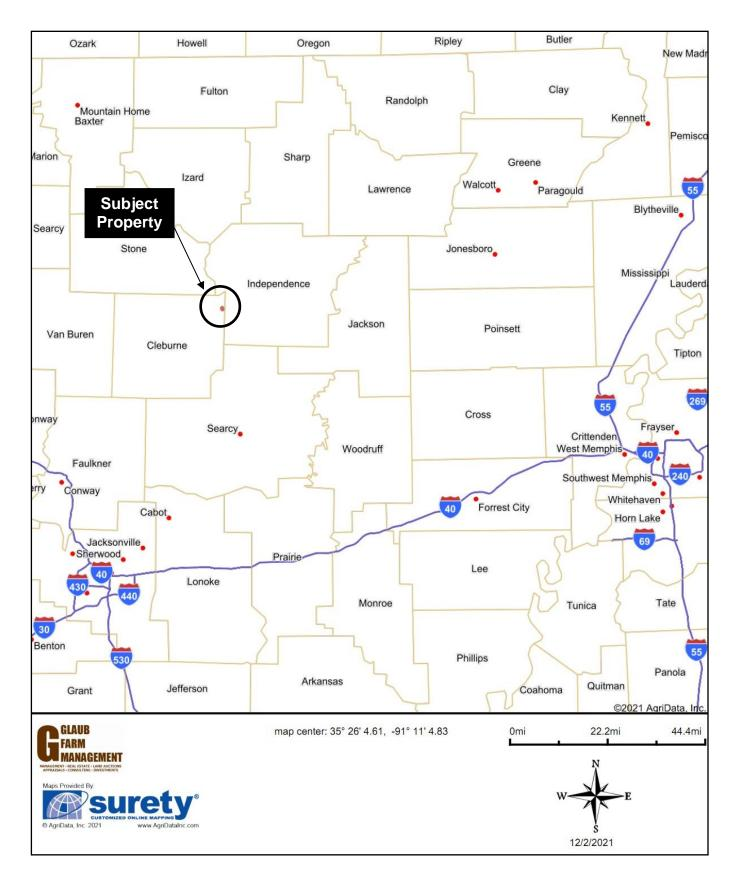
Lease: Property is not currently under any leases.

Oil, Gas & Mineral: All rights owned will transfer.

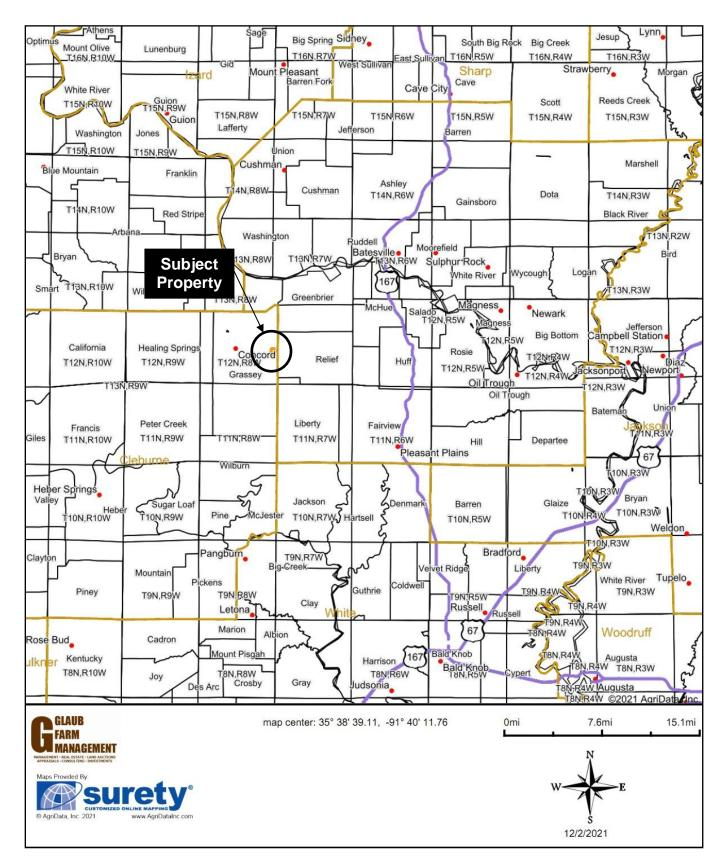
Online Map:	Click Here
Video:	Click Here

**Asking Price**: \$169,000

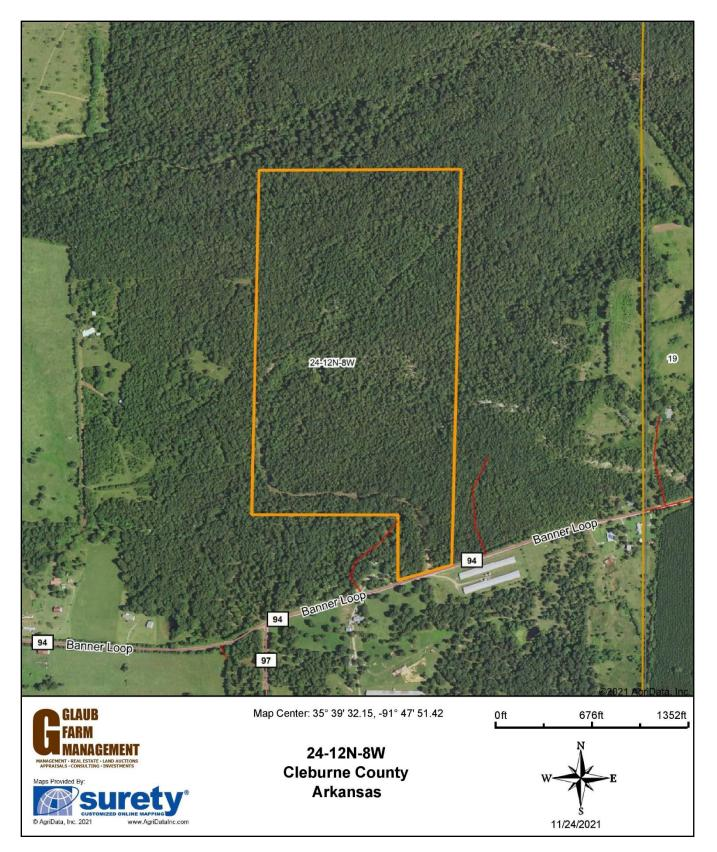
#### **GENERAL LOCATION MAP**



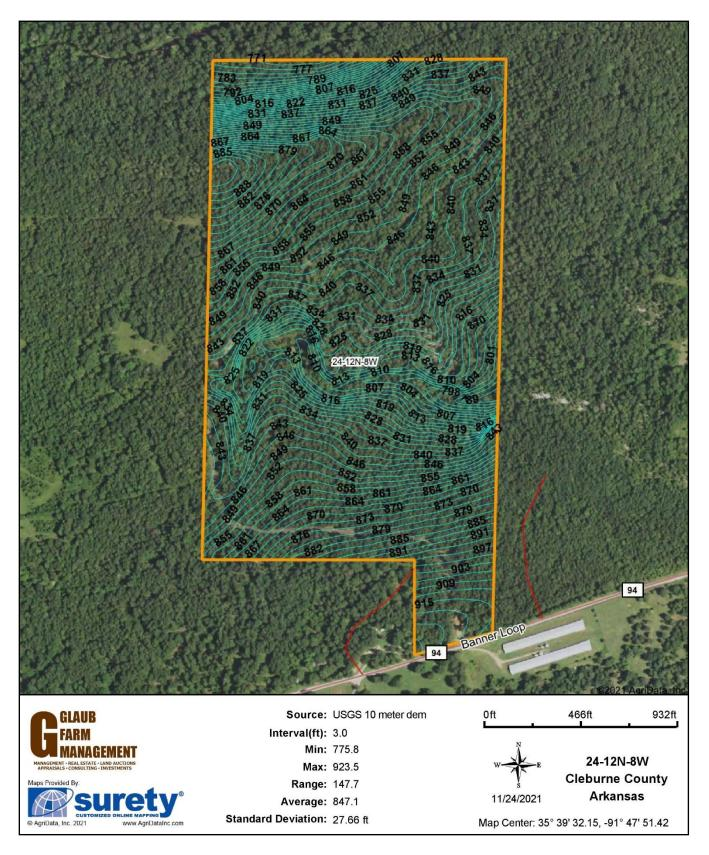
#### **REGIONAL MAP**



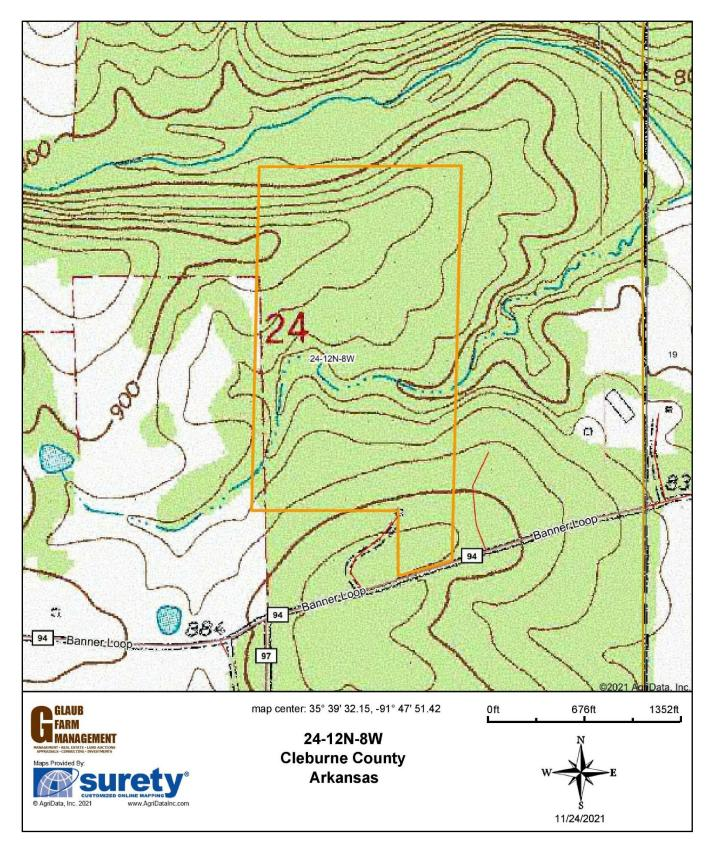
#### Aerial Map



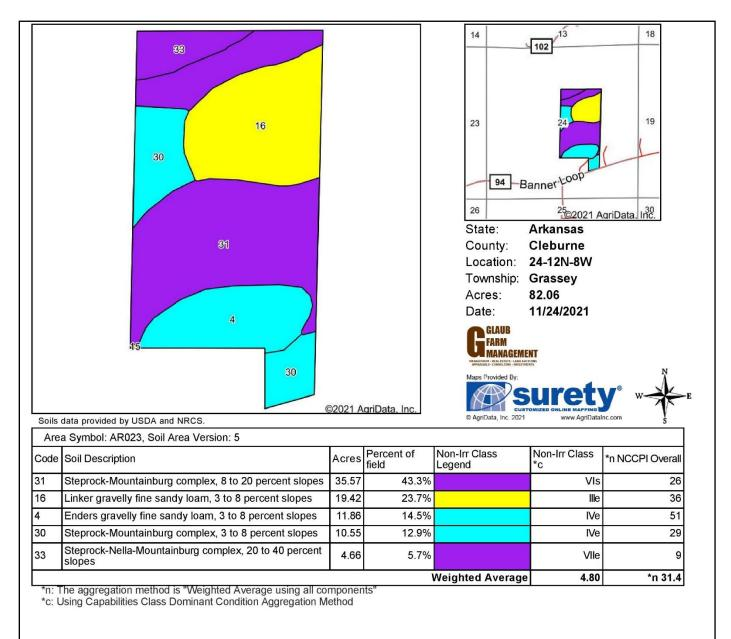
#### **Topographic Map**



#### Area Topography Map

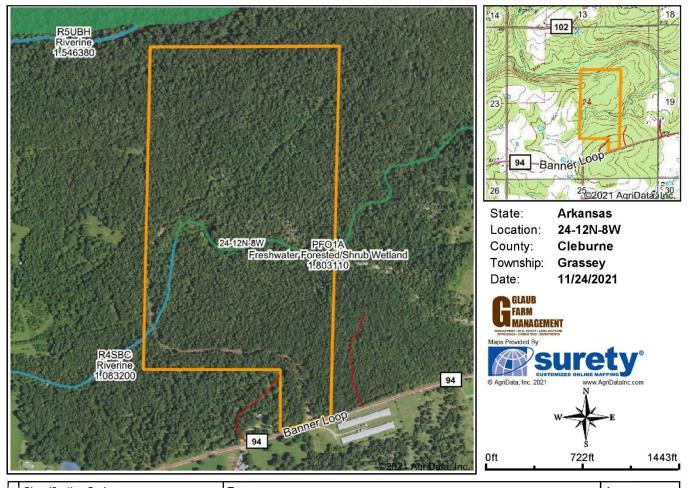


#### Soils Map



Soils data provided by USDA and NRCS.

#### Wetlands Map



Classification Code	Туре	Acres
PFO1A Freshwater Forested/Shrub Wetland		0.64
R4SBC	Riverine	0.36
	Total Acres	1.00

## FEMA Map

CLEBURNE COUNTY      050424      Cleburne      Regular      82.06      7        Map Change      Date      Case No.      Acres      8									
Map Change  Date  Case No.  Acres    No			Number	1. J. 1. 1. 1. 1. 1. 1. 1. 1. 1. 1. 1. 1. 1.			licipation		Percent
Map Change    Date    Case No.    Acres      No    Image: Case No.    Image: Case No.    Image: Case No.    Image: Case No.      Zone    SubType    Description    Acres      X    AREA OF MINIMAL FLOOD HAZARD    Outside 500-year Floodplain    82.06      Image: Case No.    Image: Case No.    Image: Case No.    Image: Case No.      X    AREA OF MINIMAL FLOOD HAZARD    Outside 500-year Floodplain    82.06      Panel    Effective Date    Acres      05023C0100D    2/16/2006    82.06	CLEBURN	IE COUNTY	050424	Cleburne		Regular			
No      Description      Acres        Zone      SubType      Description      Acres        X      AREA OF MINIMAL FLOOD HAZARD      Outside 500-year Floodplain      82.06        V      Panel      Effective Date      Acres        05023C0100D      2/16/2006      82.06	and the second		inter in th				Tot		
Zone  SubType  Description  Acres    X  AREA OF MINIMAL FLOOD HAZARD  Outside 500-year Floodplain  82.06    Image: SubType  Image: SubType  Image: SubType  State    V  AREA OF MINIMAL FLOOD HAZARD  Outside 500-year Floodplain  82.06    Image: SubType  Image: SubType  Image: SubType  State    Panel  Effective Date  Acres    05023C0100D  2/16/2006  82.06		nge	Date	te Case No.				Percent	
X      AREA OF MINIMAL FLOOD HAZARD      Outside 500-year Floodplain      82.06        Total      82.06        Panel      Effective Date      Acres        05023C0100D      2/16/2006      82.06									
Total      82.06        Panel      Effective Date      Acres        05023C0100D      2/16/2006      82.06								Percent	
Panel      Effective Date      Acres        05023C0100D      2/16/2006      82.06					Outside 5	ouu-year F			
05023C0100D 2/16/2006 82.06						all 00.00			
			ı				10		
Total 62.06		1000			Date		10	Acres	Percent
		100D			Date			Acres	Percent

## **PICTURES**



